

## Study Introduction







## Study Background



- Colorado Front Range Trail (CFRT) by Colorado Parks & Wildlife
  - Planned Multi-use Trail from Wyoming to New Mexico
  - Identified the Scenic Highway of Legends (SHOL) Byway as the Southern Mountain Loop (SML)
- Transportation Alternatives Program (TAP) Grant
  - Advance the planning of the CFRT along the SML
  - Submitted by Huerfano/Las Animas Counties administered by SCCOG
- CDOT Interested in highway safety along the SHOL
- SCCOG/CDOT Partnership Perform an integrated highway safety and trail planning study as a <u>Planning and Environmental Linkages</u> (<u>PEL</u>) Study







## What is a PEL Study



- Planning-level study for transportation issues and environmental concerns along a corridor.
- Decision-making tool for "projects".
- Enables CDOT and local agencies to advance projects into next steps based on priorities and funding.
  - NEPA (National Environmental Policy Act)
  - Permitting
  - Design and Construction

#### **Planning Decisions**

- Scope and limits of projects
- Environmental setting and issues
- Plan for implementation

### **Planning Analysis**

- Travel characteristics and demand
- Economic development and land use
- Natural and manmade environment
- Agency and public involvement

## PEL Process: Enabling Action



#### **PLANNING CONTEXT**



**CDOT SAFETY REPORTS** 



CDOT/CFRT/COUNTY/ CITY TRAIL PLANS



CDOT BYWAY AND SHOL CORRIDOR PLANS





#### PROJECT(S) DESIGN AND CONSTRUCTION

CDOT

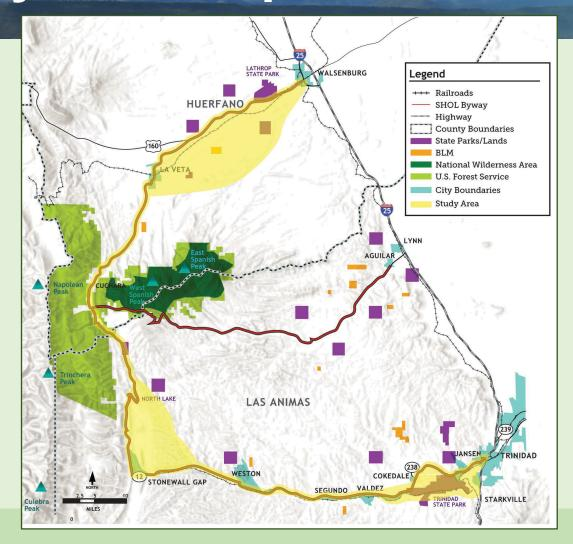
SAFETY HIGHWAY (W/ BIKE/TRAIL) PROJECTS

LOCAL AGENCIES

OFF-HIGHWAY
BIKE/TRAIL PROJECTS

SHOL (W/ CDOT) PULL-OFFS AND SIGNAGE PROJECTS

### Study Area Map





- Consistent with CFRT Master Plan
- Aligns with Scenic Highway of Legends Byway (US 160 and SH 12)
- Encompasses range of alternative routes
- Communities:
  - La Veta
  - Cuchara
  - Stonewall
  - Historic Mining Communities

## **Draft Purpose and Need**



### **PURPOSE**

The purpose of the project is to improve highway safety and provide a regional and local multi-use trail along the Scenic Highway of Legends Byway between Walsenburg and Trinidad.

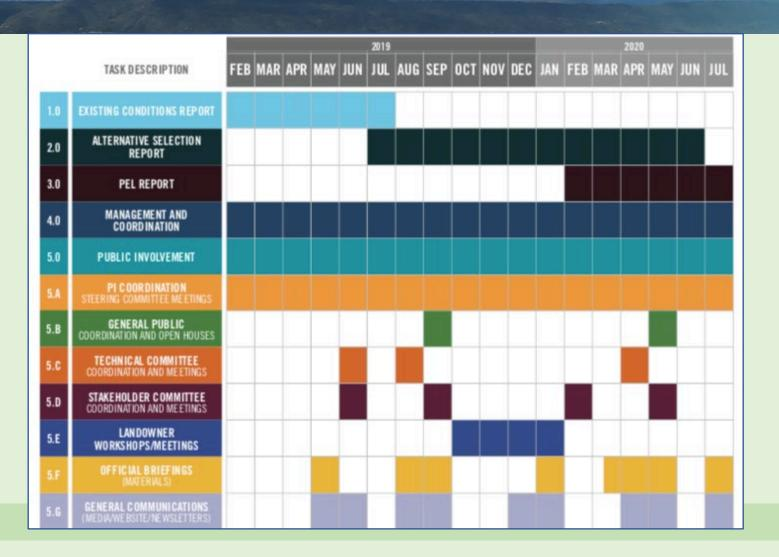
### **NEED**

Integrated improvements to address:

- Highway Safety
  - Wildlife Crossings
  - Substandard Roadway Configurations
  - Rural-Urban Transitions
  - Bicycle and Pedestrian Safety
- Regional and Local Multi-Use Trail
  - Accommodations
  - Connections

## Study Process and Schedule





### **Agency/Public Information**

- Study Intro June/July 2019
- Existing Issues Aug/Sept 2019
- Alternatives Dec/Jan 2020
- Recommendations April/May 2020
- Implementation Plan July 2020

## Agency/Public Involvement



- Goal Active engagement with local opinions/views
- Study Committees (Technical/Steering/Stakeholder)
- Public Open Houses
- Communication Tools:
  - Website (SCCOG/CDOT)
  - Press Releases
  - Social Media
  - Newsletters/Fact Sheets
  - Email
  - Posters
  - Postcard Mailings



Study Stakeholder Committee with Signed Charter – June 19, 2019

## Status of Study – Recent Events

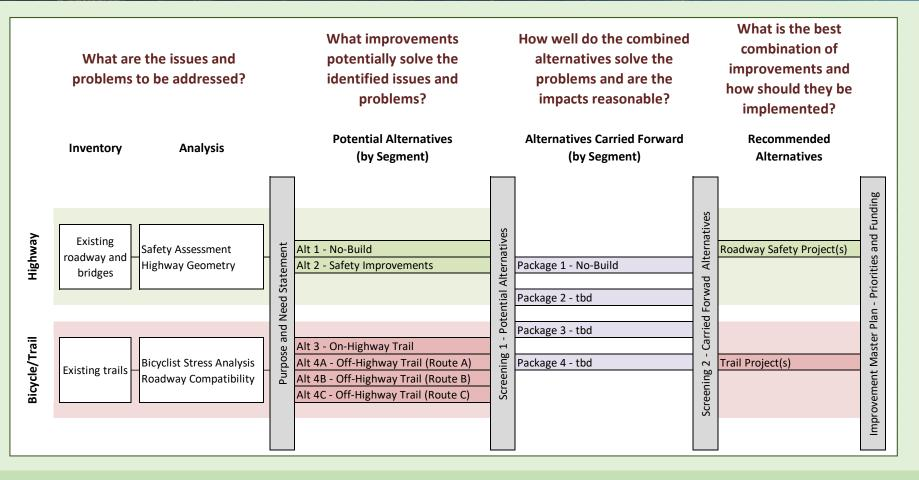


- Existing Conditions Analysis:
  - Purpose and Need
  - Safety Assessment Study
  - Existing Corridor Conditions Report
  - Two Rounds Committee Meetings
- Local Coffee Chats August
- Community Events August
- Public Open House Sept. 18<sup>th</sup>
- Next Phase Alternatives Development



### **Potential Alternatives**





# Alternatives Evaluation Process

### Range of Alternatives:

- No-build
- Highway Safety
- On-highway Trail
- Off-highway Trail
- Byway-related Features

## Highway Safety Alternative



- General Edge Rumble Strips, Review Signage (Curves)
- Wildlife Crossings (4 Locations) Evaluate mitigation options
- Widen Roadway Shoulders
- Roadway Configuration (3 Locations) Evaluate improvements
- Access & Intersections (3 Locations) Evaluate improvements
- Bicyclist Safety Signage and pavement markings
- Pedestrian Crossings Assess and correct as appropriate
  - La Veta, Cuchara and Stonewall



Location	Recommended Shoulder Width
Walsenburg to US 160/SH 12 Intersection	8'
US 160/SH 12 Intersection to La Veta	6'
La Veta to Cuchara	8'
Cuchara to County Road 47.7 (Valdez)	4'
County Road 47.7 (Valdez) to County Road 18.3 (Madrid Bridge)	6'
County Road 18.3 (Madrid Bridge) to Trinidad	8'



# Multi-use Trail Alternatives



### On-Highway

• Within CDOT ROW

### Off-Highway

Outside CDOT ROW







# On-Highway (Buffer) Trail Alternative







# On-Highway (Separated) Trail Alt.







# Off-Highway Trail Alternative





## Multi-use Trail Design Standards



- Colorado Front Range Trail
  - Not regulations or requirements
  - Meet ADA and AASHTO standards
  - Separated shared-use trail is ideal
  - Separation from road by open space or barrier(s)
    - 5 –foot (horizontal) or 42-inch vertical
  - Non-motorized uses only
  - 10-foot wide is ideal
  - Surface type depends on location and use
- CDOT
  - Trail and shoulder Width
  - Cross-Slope
  - Vertical Gradient / Slope
  - Intersection Site Distance
  - Vertical clearance (i.e., underpass)





## **Trail Routing Considerations**



- Purpose and Need
- Improving Safety for bicyclists, pedestrians, equestrians of all ages and abilities
- Access to/for greatest number of residents and visitors
- Connections to/between communities
- Recreational amenities (campgrounds, trailheads, trails)
- Cultural features/landmarks (plazas)











## Trail Routing Considerations



- Avoidance of Adverse Environmental Impacts
- Feasibility (Engineering/Cost/Right-of-way)
- Implementation in segments or phases
- Marketability (Tourism/Visitation)
- Long-term ownership & maintenance





## **Byway-related Features**



- Pulloffs
- Need for public restrooms and refuge
- Public areas for picnics
- Interpretive signage expanded
- Cultural amenities for the greatest number of visitors
- Focal point for each community
- Access to cultural amenities for the greatest number of visitors





## Next Steps – Upcoming Events



- Existing Conditions Analysis Wrap up
- Level 1 Alternatives Screening October 2019
- Local Coffee Chats Winter
- Committee Mtgs. No. 3 February 2020

**Study Hotline = (719) 427-1078** 



## Discussion and Questions



